EKME: #4061684

Approved on June 13, 2019

Amended on June 24, 2019

Amended on August 7, 2019

This conservation harvesting plan (CHP) applies to all **Gulf Nova Scotia** fixed gear licence holders fishing Atlantic halibut in Northwest Atlantic Fisheries Organization (NAFO) Divisions 4RST with vessels less than 19.81 metres in overall length from **May 15**, **2019 to May 14**, **2020**.

When fishing in a particular area, the CHP for that area will apply. It is to be noted that this CHP is subject to change following ministerial decisions or annual review. Directed fishing for any other groundfish species will require a separate CHP.

The conservation measures during the fishery are as follows:

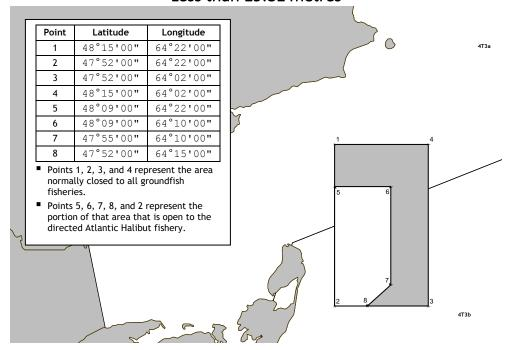
### 1. Protection of spawning fish and concentration of juveniles

The protection of fish during the spawning period and areas where there are concentrations of juveniles is a priority that the Department and the industry consider very important for the reconstruction of the cod stock in the Gulf of Saint Lawrence. The following conservation measures will apply:

- Closure of all groundfish fisheries from April 1 to June 23 in part of the NAFO Division 4R offshore from St. Georges Bay and Port au Port Bay which is recognized as a spawning area.
- Closure by variation order of all groundfish fisheries from January 1 to December 31 in part of groundfish fishing areas 4T3a+b known as Miscou Bank which is a recognized cod concentration area. However, a portion of this area will be open for the directed Atlantic halibut fishery (see map below).
- Permanent closure of all groundfish fisheries from January 1 to December 31 in groundfish fishing area 4T5 known as Shediac Valley, which is recognized as a juvenile area.

The following map represents the Miscou Bank closure, as well as the portion of that area that is open to the directed Atlantic halibut fishery.

NOTE: When the geographic boundary of an area is expressed in Latitude and Longitude, those point references are based on the geodesic system North American Datum 1983 (NAD83). Positions are expressed in degrees, minutes and seconds.



#### 2. Participants

For the purposes of this CHP, fish harvesters who belong to the **Gulf Nova Scotia** fixed gear fleet are fish harvesters having their homeport in the province of **Nova Scotia** adjacent to NAFO Division 4T, and using vessel classes **A-69** (spring fishery) or **A-146** (summer fishery). Also, fish harvesters may participate in the spring <u>or</u> summer fishery – they may not participate in both.

#### 3. Allocation

The total Atlantic halibut allocation for the **Gulf Nova Scotia** fixed gear fleet will be **75.291 metric tonnes** in total for 2019/2020. This consists of an initial allocation of **64.540 t**, plus a quota carry forward from 2018/2019 in the amount of **2.944 t** that was added to the 2018/2019 allocation and the quota transfer from 4Vn in the amount of **7.807 t**. The spring fishery allocation will be a total of **45.800 t** and the summer fishery allocation will be **29.491 t**.

Any overrun of the 2019/2020 allocation will be taken on a one-to-one basis from the 2020/2021 allocation of Atlantic halibut assigned to this fleet.

	Quota Amount (t)	Spring Fishery (t)	Summer Fishery (t)
28.5 t + 4Vn transfer (7.807t) 80 / 20 split Spring / Summer	36.307	29.046	7.261
Remaining initial allocation 50-50 split Spring / Summer	36.040	18.020	18.020
Carry-over/ reconciliation	2.944	-1.266	2.944 ( +1.266)
Total	75.291	45.800	29.491

### 4. Fishing gear

### Longline only

Fishery	Minimum hook size	Maximum number of hooks
Spring	Equal to or greater than 15.4 mm	unlimited in accordance with the quantities authorized in the licence.
Summer	Equal to or greater than 15.4 mm	1500

When fishing in the closed static area or in an area closed under the Dynamic Protocol Closures to protect the North Atlantic right whale, fishers are required to:

- Closely attend the fishing gears at all time;
- Remove all the fishing gear from the water as soon as North Atlantic right whales are observed in the fishing area; and
- Remove all the fishing gear from the water before returning to the wharf.

See section 15 for more details.

#### 5. By-Catch Limits

By-catch is defined as the weight of a by-catch species divided by the weight of the directed species, in this case, Atlantic halibut. If below by-catch limits are exceeded, the fishery may be closed. By-catch of groundfish species <a href="may not be released">may not be released</a> unless a condition of licence authorizes to do so. For management purposes, the individual by-catch limits of groundfish while directing for Atlantic halibut are as follows:

Cod Maximum daily limit **45 kg** or **30%**, whichever is greater

White hake and American plaice Maximum daily limit of **10%** 

Other species of groundfish 25%

#### 6. Small Fish Protocol

The small fish protocol that will apply:

•	Cod	43 cm
•	American Plaice	30 cm
•	Witch Flounder	30 cm
•	White Hake	45 cm
•	Winter Flounder / Yellowtail Flounder	25 cm
•	Atlantic Halibut	85 cm
•	Greenland Halibut	44 cm
	Redfish	22 cm

Areas will be closed for specified fleet sectors when the <u>number</u> of undersized fish reaches or exceeds **15**% of the catch of any of the above species. Where there is a requirement by condition of licence to release undersized fish to the water, it will not be counted within the small fish protocol. Undersized fish **may not be released** unless a condition of licence authorizes to do so.

#### 7. Logbooks & combined forms

Logbooks are mandatory for all fish harvesters with homeports in the **Gulf Region**. They must be completed each fishing day.

#### 8. Dockside Monitoring

Dockside monitoring program (DMP) will apply for 100% of landings.

#### 9. Observer Coverage

Industry funded at sea observer coverage:

- For vessels less than 13.71 metres: Minimum of 10% applies
- For vessels greater than 13.71 metres: Minimum of 15% applies

Fish harvesters are required to contact the DFO Vessel Hail-Out System at **1-800-561-2467**, at least **10 hours before leaving** on each fishing trip (mandatory hail-out).

### 10. Catch Monitoring and Test Fishery

In cases where fishing takes place over several days, there could be fishing closures for fleets due to excessive captures of small fish or bycatch. Small fish and by-catch closures will be of a minimum duration of ten days. The cost of conducting all test fisheries must be borne by industry. If a fishery is closed, it will not re-open unless DFO feels that it can be effectively monitored and controlled. If any particular fishery is closed twice during the year because of high levels of small fish or incidental catch, the fishery may remain closed for the remainder of the year.

#### 11. Fishing Seasons

The following seasons will be in effect during the current management cycle.

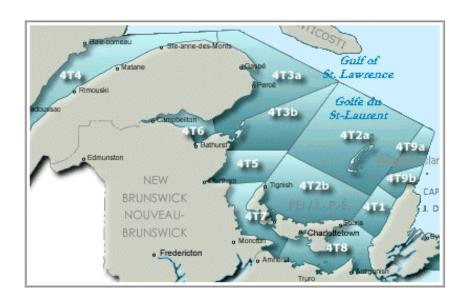
Groundfish fishing areas	Openings
4T1, 4T2(a+b), 4T4, 4T6, 4T8 & 4T9 (a+b)	May 15 to May 14 of the following year.
4T3 (a) and 4T3 (b)	May 15 to May 14 of the following year, except portion of
	Miscou bank
4T4	May 15 to May 14 of the following year
4T5 and 4T7	No directed fishery

However, the actual opening dates for the Gulf Nova Scotia fixed-gear fleet will be as follows:

	Dates and time (ADT)	Fishing areas
Spring fishery	Starting on June 19 at 5:00 hrs and ending on June 20 at 17:00 hrs	4T9a and 4T9b
	Starting on June 27 at 5:00 hrs and ending on June 27 at 13:00 hrs	

Summer fishery	Starting on August 27 at 6:00 hrs and ending on	4T1, 4T8, 4T2b,
	August 30 at 20:00hrs and starting on Sept 3 at	4T2a
	6:00 hrs and ending on Sept 6 at 20:00 hrs	

Any unused quota may be made available to this fleet before May 14, 2020, pending approval of an amended CHP.



If, after the prescribed fishing period, the total catch is over 90% of the quota, the objective will be considered to have been reached and the fishery will not reopen. If, after the prescribed period, the 90% threshold has not been harvested, industry and departmental representatives will consider a reduced period of fishing to reach the objective.

#### 12. Quota Reconciliation

Quota reconciliation provides that any overharvest of a quota in one year, on an Individual Quota regime or in a competitive fishery, will be accounted for in advance of the following fishing season. Quota overruns by a licence holder or by a fleet during a fishing management cycle will be deducted from quotas for the following season on a one-for-one basis.

In the month following the end of the fishing season, the Department makes any necessary changes to quotas for the current year based on quota overruns, if applicable.

#### 13. Species at Risk Act

Pursuant to the Species at Risk Act (SARA), no person shall kill, harm, harass, capture, take, possess, collect, buy, sell or trade an individual or any part or derivate of a wildlife species designated as extirpated, endangered or threatened.

At the time this Management Plan is promulgated, the Atlantic species targeted by these measures are the following ones: Spotted wolfish (threatened), Northern wolfish (threatened), Leatherback Turtle (endangered) and Atlantic Walrus (Northwest Atlantic population) (extirpated). New species could be added to the SARA within the year.

All by-catches of species identified above must be returned to the water and released in the exact capture location and, if the fish is still alive, with as little harm as possible. The information related to species at risk shall be collected for each fishing trip where such a species at risk shall be

collected for each fishing trip where such a species is caught. This information must be entered into the Species at Risk logbook and sent to fisheries and Oceans Canada immediately after the fishing trip.

#### 14. Closures for the protection of corals and sponges

On December 15, 2017, sensitive benthic areas were closed to all fishing using bottom touching gears in order to protect corals and sponges. You will find the coordinates and a map of those closures on the following website: http://www.dfo-mpo.gc.ca/oceans/ceccsr-cerceef/egsl-eng.html.

A portion of the closure called "Gulf-East" may be situated in 4T9a.

**15.** The following management measures will be in effect in 2019 for monitoring purposes and to minimize the risks of interactions with the North Atlantic Right Whale (NARW):

#### Notification of Presence of North Atlantic Right Whales

- After being given notice of a fishing area closure due to the presence of NARW by one or more of the following methods:
  - (a)broadcasting the notice over a commercial or marine radio station, a radio station operatedby the Department or a radio station located on a vessel under contract to the Department thatbroadcasts in the area or in the vicinity of the area affected by the variation:
  - (b) transmitting the notice by electronic means to those persons;
  - (c) posting the notice on the web site of the Department or of the province;
  - (d) having a fishery officer or fishery guardian give oral notice thereof to those persons

#### The licence holder/operator must:

- i) Closely attend the fishing gears at all time in the affected area (s):
- ii) Remove all the fishing gear from the water as soon as North Atlantic right whales are observed in the vicinity of the fishing gear and when it is safe to do so; and
- iii) Remove all the fishing gear from the water before returning to the Wharf.

For the purpose of item i) closely attend means the licence holder/operator must stay at the fishing site at all times and be able to remove the fishing gear from the water once a North Atlantic right whale is observed in the vicinity of the fishing gear.

#### Requirement to report lost and retrieved gear:

- Since 2018, licence holders must report lost gear to DFO. This management measure
  will allow the amount of gear lost annually to be quantified and help identify the need to
  increase efforts to retrieve gear that has been lost, which would reduce the risk of whale
  entanglements.
- Starting in 2019, licence holders must report the retrieval of any of their own gear previously reported lost to DFO. Retrieval of a fishing gear can only occur under a valid fishing licence and only in relation to the fishing gear authorized by the fishing licence (new requirement).

To report lost or retrieved gear, licence holders must complete and submit the *Lost Fishing Gear* form or the *Retrieval of Previously Reported Fishing Gear* form, included in their licence conditions and available online at <a href="http://www.dfo-mpo.gc.ca/fisheries-peches/commercial-commerciale/index-eng.html">http://www.dfo-mpo.gc.ca/fisheries-peches/commercial-commerciale/index-eng.html</a>.

- The appropriate forms must be completed and submitted within 24 hours of entering to port (new timeframe).
- Specific information of what must be reported is identified in the forms.

### Requirement to report interactions with marine mammals:

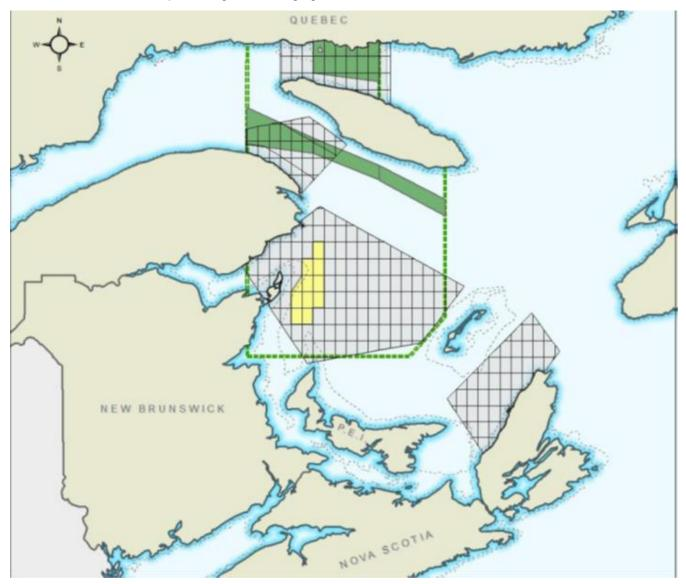
- In order to comply with the implementation of the US Marine Mammals Protection Act (MMPA) regulations, licence holders must now-provide information regarding all interactions with a marine mammal including: bycatch, collisions and all sightings of entangled marine mammals that occur during fishing expeditions.

The information provided on the form will be used by DFO to estimate levels of accidental mortality and injury to marine mammals. This information will allow DFO to better assess the types of threats that may affect Canada's marine mammals and to develop mitigation strategies.

#### What to do if you observe a NARW

- It is important to maintain a minimum distance of 100 meters from the animal. Details regarding sightings of live and free-swimming NARW may be provided to DFO at:
   XMARWhalesightings@dfo-mpo.gc.ca
   or by phone at 1-844-800-8568. If you observe this species, please send your contact information and information about the sighting (date, time, geographical position, number of individuals, photos and videos etc.
- If you see a NARW entangled in fishing gear, you should not under any circumstances attempt to release it on your own. The behaviour of an entangled whale is unpredictable and dangerous. You should contact the Marine Animal Response Society at 1-866-567-6277 as soon as possible to share information that will help to organize an appropriate response by experts (time and position of the entangled animal, behavior of the individual, details on the weather and the state of the sea, photos or videos, etc.

Map showing of the foraging areas and the static closure



#### 16. Other Management Measures

The Department will continue to monitor the level of dumping and discarding of groundfish at sea. An industry funded sampling program is already in place to collect data to monitor small fish and by-catch. The sampling program will further be enhanced to include the collection of additional data to monitor discard of groundfish. If a fleet sector or an individual is suspected of dumping and discarding groundfish at sea, the industry funded at-sea observer coverage may be increased up to 100%. The Department will continue to apply quota reconciliation.